

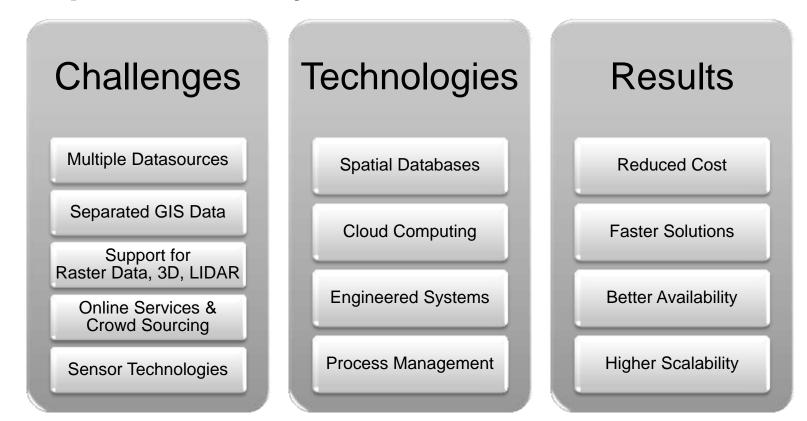


ORACLE

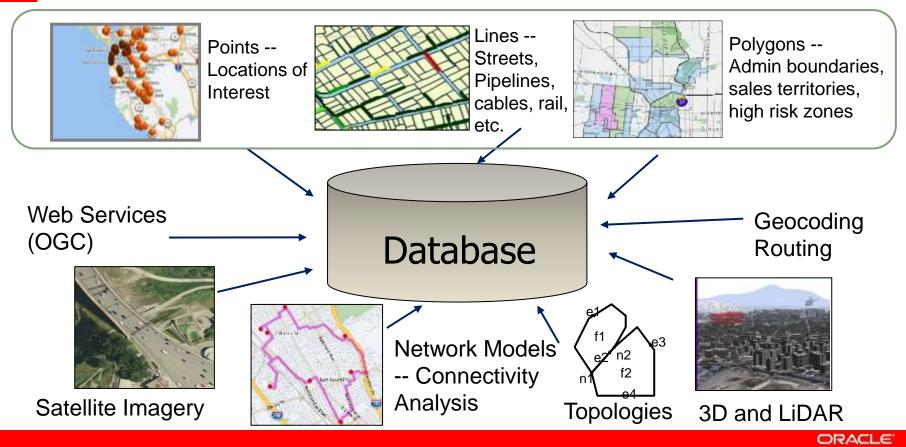
How to Operate a Spatial Data Infrastructure Efficiently

Hans Viehmann Product Manager EMEA

Topics for today



Integrate all spatial content



4 Copyright © 2012, Oracle and/or its affiliates. All rights reserved.

Customer Case

geoproxy Thuringia, INSPIRE-Services

0000000000000







ORACLE

implemented

by

5 Copyright © 2012, Oracle and/or its affiliates. All rights reserved.

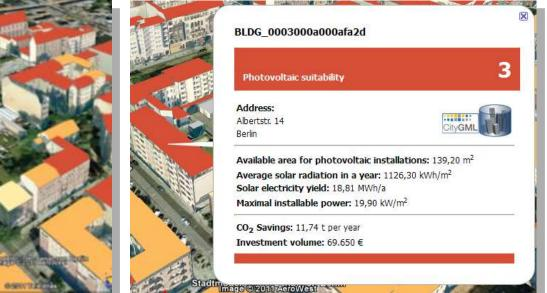
http://www.oracle.com/lang/de/referenzen/profile/customer_snapshot_thueringen_geoproxy_de.pdf

Customer Case (3D)

Solaratlas Berlin

- 3D City Model of the City of Berlin, implemented by TU Berlin
- Estimated Solar Potential
- CityGML Standard in 3DCityDB

recognized with Oracle Spatial Excellence Award






Integrated Graph Analytics

```
Uncover Social Relationships:
```

```
SELECT c_id, relationship
FROM Customers
WHERE SEM_RELATED
(friends,
    'rdfs:subClassOf',
    'current_customer',
    'Social_ontology' = 1)
AND SEM_DISTANCE() <= 2;</pre>
```



=> Broad user community and all BI tools can leverage Data Mining
 => Parallelism dramatically and transparently improves performance

Seeking Order through Standards

- ISO
 - TC 211
 - TC 204
- Open Geospatial Consortium
 - Simple Features
 - GML, KML
 - Web Services
- De-facto Standards
 - SHP, MGE, DXF
- Java, .NET, Flash

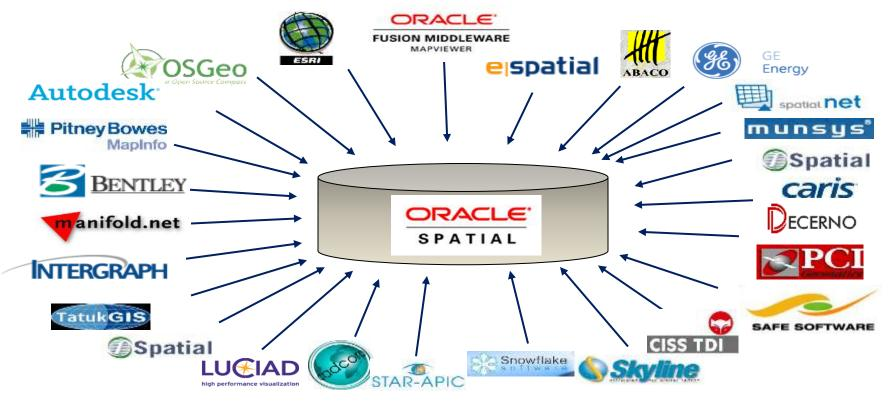
"We intend to complete development for a new suite of tools for developing the next generation of applications. And there are several interesting things with the next generation of tools, but perhaps the single most interesting thing about them is that for the first time a major application company is going to commit to an absolute standards-based development environment."

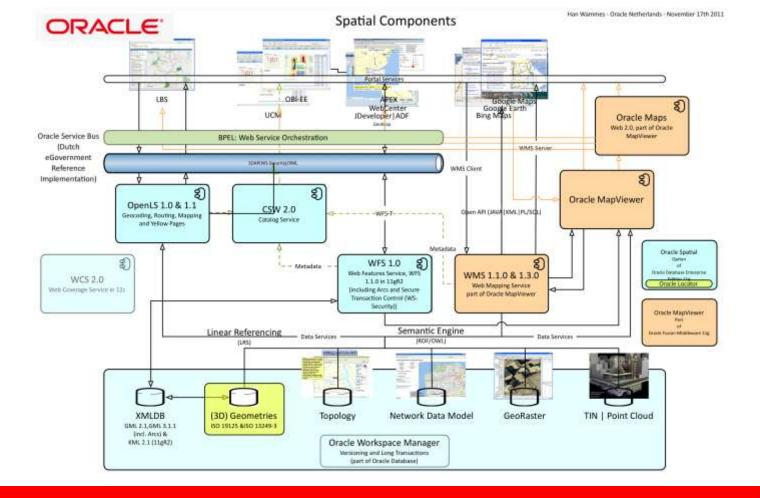
- Larry Ellison



ORACLE

Open and Interoperable





Recommendations

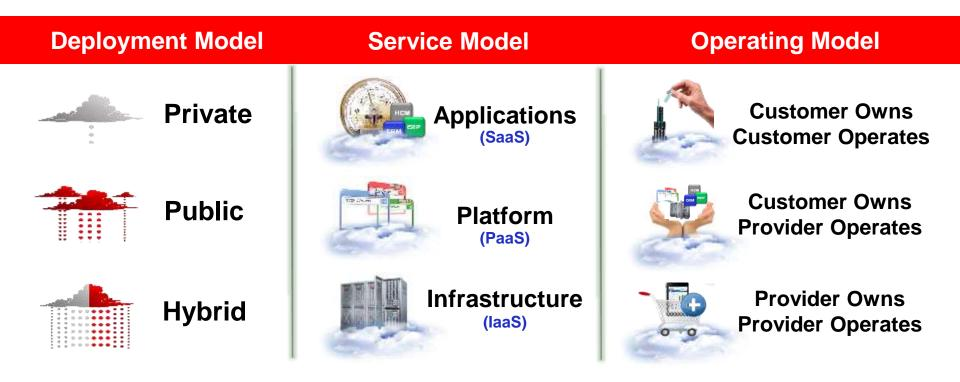
- consolidate various kinds of Geospatial data sources into a consistent database and business process infrastructure
 - reduce operational cost, reduce training cost
 - leverage infrastructure capabilities security, availability,
 - leverage existing IT tools and skills
 - use of Spatial data in business processes
 - simplify solution development
- design for scalability
 - anticipate increasing load from online services, crowd sourcing, ...

- use open standards
 - protect investment, use best-of-breed components

Next level: Cloud Computing for SDIs

- reduce management cost by using a central hosted platform
- reduce CapEx by using hosted services
- achieve elasticity to address variable load
- reduce time-to-market through self-service and higher degree of automation

Running SDIs on a Cloud Infrastructure



Customers Have a Choice of Clouds

Private, Public, Hybrid

Exclusive

Shared by multiple organizations



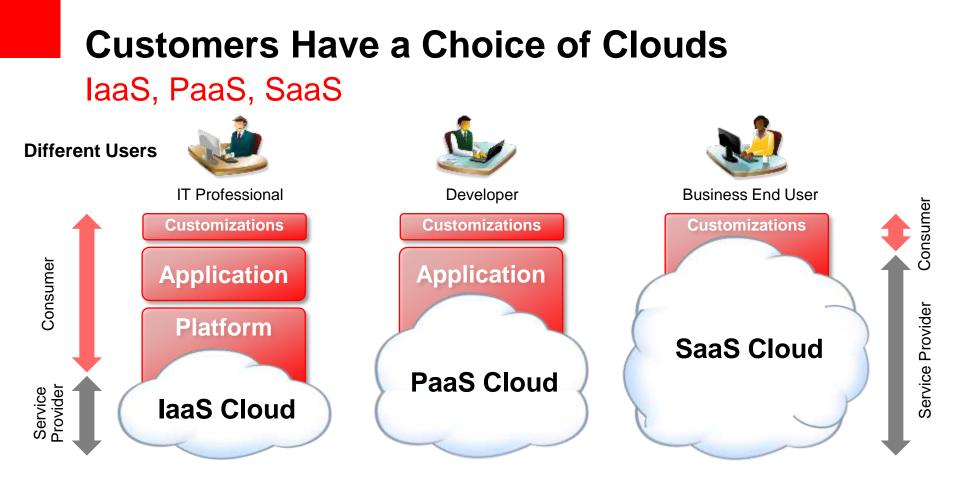
Hybrid Cloud

Public Cloud

- CapEx & OpEx
- Lower total costs
- Control & visibility
- Multiple apps sharing resources

- Cloudbursting overdraft for peak loads
- Dev/Test & production
- B2B integration

- OpEx
- Fast & inexpensive to start
- Outsourced services
- Multiple tenants sharing resources



Flexible Adoption – Roadmap to Cloud



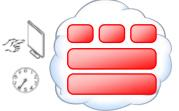
Traditional Silos

- Physical
- Dedicated
- Static
- Heterogeneous
- Disparate
 Spatial Data



Consolidated

- Virtual
- Shared platform
- Dynamic
- Standardized platform & infrastructure
- Integrated Spatial Data



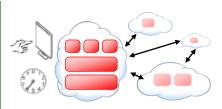
Private Cloud

- Self-service
- Auto-scaling
- Metering & chargeback
- Capacity planning



Public Cloud

- Specialized
- Shared
- Standardized



Hybrid Cloud

- Federation across public & private clouds
- Interoperability
- Cloudbursting

Start with consolidation • Extend to private cloud • Use public cloud where appropriate


Server Virtualization and Clustering Deliver Resource Pooling and Elastic Scalability

Server Virtualization Make one physical resource look like many

Clustering

Make many physical resources look like one





Both server virtualization and clustering are key technologies for cloud

Exadata, Exalogic, SPARC SuperCluster Extreme Performance, Engineered Systems

- Unmatched performance, simplified deployment, lower total cost
- Building blocks for consolidation and cloud computing



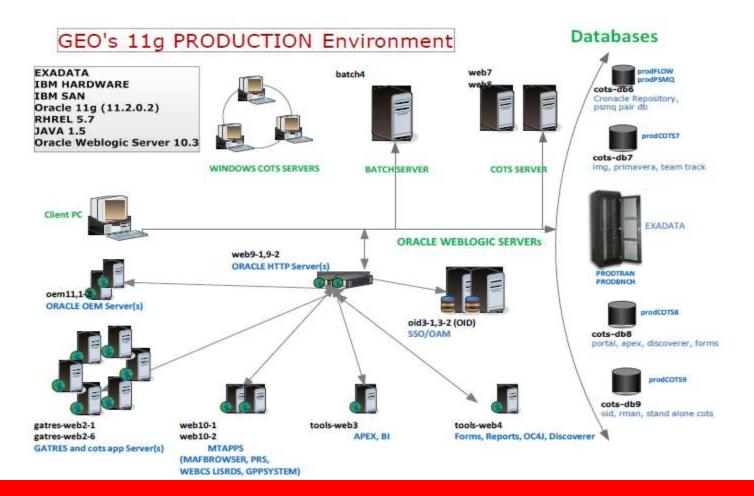
Customer case: US Census Bureau

Exadata for Specialist Geospatial Applications

- US Census provide high quality data about US people and economy
- TIGER: digital map of US (and Puerto Rico & island areas)
- MAF: master address file including history
- MAF/TIGER are mission critical systems on Oracle Spatial supporting Census' statistical programs
- >500 users maintaining spatial data concurrently
- 1:1 migration from existing environment to Exadata
 - no further optimization on Exadata yet (as of May 2012)

Processing Constraints

- Complex Spatial Database, quite large, mission critical
- Growing at 10-15% annually
- Demands from user community for spatial and temporal accuracy and quality
- Stringent processing deadlines remain, so GEO is processing more data in shorter time
- Oracle database on >100 nodes, scores of applications
- Cache fusion



Benefits Realized so far

- Creation of a new data set two times faster
- Indexing over two times faster
- Partial product update four to over six times faster
- Data cleansing over twenty times faster
- Compression over factor two to four times for data
- all results based on a 1:1 migration without further optimization
- processing time is total elapsed time, not only determined by database

Benefits Realized so far

- Out of the box solution helped advance schedule by months
- One vendor, facilitated one comprehensive solution
- Larger queue sizes for batch jobs without cache fusion
- Reduction in overall calendar time for projects
- DSF Refresh: 98% completed in 6 days versus 3 weeks
- Benchmarking progressing at <50% legacy time

Recommendations

- develop a vision to move to cloud computing
 - save operational cost, improve time-to-market
- start with file and database consolidation
 - reduce complexity, improve security & availability
- consider engineered systems for consolidation
 - save operational cost, reduce deployment time, improve scalability
- integrate geospatial data in all layers of the stack
 - simplify SW development, improve security & availability
- use standards wherever possible
 - protect investments, improve interoperability

Hardware and Software

ORACLE

Engineered to Work Together



"Oracle continues its remarkably consistent strategy of including spatial capabilities within its database and application deployment platform. ... Oracle offers a wide range of spatial capabilities across its product line that provide foundation-level SIM capabilities for enterprise applications – including industry-specific applications.

Oracle maintains a dominant position as the spatial data repository for medium-sized and large spatial systems. ..."

David Sonnen and Dan Vesset



Source: IDC #224740. Worldwide Spatial Information Management 2010-2014 Forecast and 2009 Vendor Shares

Oracle Strategy



Complete Stack

- Best-of-breed
- Open
- Vertical Integration
- Extreme Performance
- Engineered Systems

Complete Customer Choice

- On-premise
- Private Cloud
- Public Cloud
- Hybrid Cloud



